Revista de Antropología, Ciencias de la Comunica ción y de la Información, Filosofía, Lingüística y Semiótica, Problemas del Desarrollo, la Ciencia y la Tecnología

Año 34, 2018, Especial Nº

Revista de Ciencias Humanas y Sociales ISSN 1012-1537/ ISSNe: 2477-9335 Depósito Legal pp 19340272U45



Universidad del Zulia Facultad Experimental de Ciencias Departamento de Ciencias Humanas Maracaibo - Venezuela ISSN 1012-1587/ISSNe: 2477-9385

Architecture of Cossack settlements in the 16th 18th centuries

Elena V. Ponomarenko

Scientific Research Institute of Theory and History of Architecture and Urban Planning, branch of the Central Institute for Research and Design of the Ministry of Construction and Housing and Communal Services of the Russian Federation; Samara State University of Architecture and Civil Engineering Ponomarenko@mail.ru

Abstract

The research objective is to show how Cossacks' early settlements emerged and their architectural development shaped itself in the Middle Volga and South Urals. The methodology of the study is based on a comprehensive architectural historical analysis of the layouts, composition and character of early Cossack settlements in the region in the $16^{th}-18^{th}$ centuries. In result, in the aspect of historical development, the process of formation of architectural and town-planning heritage of Cossacks may be represented as a series of an artificial environment's distinct states. In conclusion, the most significant element in the fortresssettlement composition was the fortress itself.

Key words: Cossack Freemen, Fortress, Irregular Layout.

Recibido: 04-12--2017 •Aceptado: 10-03-2018

Arquitectura de los asentamientos cosacos en los siglos XVI-XVIII

Resumen

El objetivo de la investigación es mostrar cómo surgieron los primeros asentamientos de los cosacos y cómo se desarrolló su desarrollo arquitectónico en el Volga Medio y los Urales del Sur. La metodología del estudio se basa en un análisis histórico arquitectónico integral de los diseños, la composición y el carácter de los primeros asentamientos cosacos en la región en los siglos XVI al XVIII. En consecuencia, en el aspecto del desarrollo histórico, el proceso de formación del patrimonio arquitectónico y urbanístico de los cosacos se puede representar como una serie de estados distintos de un entorno artificial. En conclusión, el elemento más significativo en la composición de asentamiento de la fortaleza fue la fortaleza en sí misma.

Palabras clave: Cosacos Freemen, Fortaleza, Disposición irregular.

1. INTRODUCTION

The urgency of the subject matter of the paper is determined by the fact that the role of Russia's regions has been on the increase; consequently, key findings and conclusion of studies underway may be critical for the work of preserving and reviving the historical environment of these settlements. Formation of historical consciousness is currently of great importance; interest in the role of regional traditional architectural and urban planning culture in modern life has been significantly increasing. The architectural and urban planning culture of the Russian Cossacks is a substantial part of the architecture and urban planning of the

Russian State provinces. Urban planning and architecture are the least studied areas of the artistic and historical culture of the Cossacks from the Volga region and entire Russia.

To reveal national features of the architectural and town-planning culture of Russian Cossacks, without any doubt, means to first study the local and regional versions of this culture. The methodology is based on a comprehensive historical architectural analysis of the most typical Cossack settlements. The cornerstone method of the study is historical architectural analysis and wide archival research leading to a generalization of data from documents, field data, ethnographic and historical materials. Relying on the historical, memorial, cultural/ideological and aesthetic aspects of the value of this architectural heritage, revealed by Shchenkov (1995), the author proposes a paradigm facilitating analysis of such settlements.

No full-scale study of the architectural and town-planning culture of the Cossacks has been done so far. The beginning of research on Volga Cossacks culture was launched in the late 19th – early 20th c. In the early 20th century, a series of works appeared where, along with such issues as the history, organization and the then current state of the Cossack Army, some attention was paid to town development and architecture. The best-investigated portion of the Cossack culture was that of the Caucasus and Kuban river communities. There is a fundamental work in two volumes by Shcherbina (1910) titled History of the Kuban Cossack Army: a history of the region, where the development of these military units was studied in a great detail. However, even in this book, only a paragraph was given to the issue of a Cossack's household. In this respect, very typical is a monograph by Shcherbina (1910) History of or Narration about Don

Cossacks. Its key subject is how the Don River Cossack Army was initially formed and subsequently developed. The Volga River Cossacks fell out of its scope and consideration.

Russian historians occasionally touched upon the subject in conjunction with other ethnographic issues. This was, first and foremost, Shcherbina (1910) with his exemplary work Split in the Ural army and attitude of spiritual and civil-military authorities in the 18th and 19th centuries. In much more detail the issue was tackled by Savelyeva in her three-volume book Ancient history of Cossacks. Middle History of Cossacks and The Don Democratic Republic. Widely known are monographs by Bibik (2001) Terek Cossacks. Pages of history and revival, Trofimov (1994) Terek Cossacks: history, traditions, customs), Klyuchevsky (2012) History of social classes in Russia, Gumilev (2003) Ancient Russia and the Great Steppe, Potto (1912) Two centuries of the Terek Cossacks, etc. But the townplanning traditions and architectural history of Cossacks is not considered there at any length, except for sporadic day-to-day life sketches. Somewhat closer to the subject are works by Starikov (1891) Historical and statistical sketch of the Orenburg Cossack Army and Krivoshchekov (1914) On the Orenburg borderline (essays on the past). On the other hand, these authors touch upon the issues linked to town-planning and architectural traditions of Cossacks only indirectly since in the main focus of their consideration are folk art, rituals and customs.

2. METHODOLOGY

The cornerstone method of the study is historical architectural analysis and wide archival research leading to a generalization of data from documents, field data, ethnographic and historical materials. The systems approach implies relying on the methods of genetic history, architectural and town-development analyses (typological and stylistic). It is particularly important that such an approach allows for considering many aspects of sub-ethnic, national and confessional peculiarities of historical settlements. We have searched through and analyzed documents from central and regional archives, museums and cartography divisions of libraries. Among other materials, we have studied extensively on cartography sources dating back to the 18th and 19th centuries: provincial maps, maps of defensive border lines and fortresses; county/district maps of fortified settlements and Cossack villages. We also did a comprehensive analysis of building plans, façade layouts and photos of most typical structures, including those inexistent by now. Multiple published sources – books by foreign and Russian geographers, travelers' memories and accounts from medieval ages, the 18th and 19th centuries, subject collections and periodicals – have been considered and analyzed.

3. RESULTS

The first Cossacks who appeared on the territory of the Middle Volga and adjacent lands in the middle of the 15th century were not soldiers of the regular army but free people involved in the robbery. Those freemen formed an independent Cossack community, the largest center of which was located near the Zhiguli Mountains. At that time, merchant convoys were moving through the Middle Volga to the Don River or the Yaik River (former name of the Ural) and sailing along the Volga. The

Middle Volga Cossack freemen were most active at the end of the 16th century. Central (Moscow) authorities tried to get these Cossacks involved into transportation along the Volga, but all these attempts were unsuccessful. In the middle of the 16th century, a part of the Cossacks remained at their original location (Fig. 1). Some of them returned to the Don; others migrated east to the river Yaik. A significant number of the Cossacks (more than 7000) stayed near the headquarters of the chieftain (Russian ataman) Yermak (the modern village of Yermakovo in the Zhiguli Mountains in Samara Oblast).



Figure 1. The map of lands accommodating the Volga Cossack Army in 1733–1776

Thus, it was the beginning of the Cossack freemen community on the territory of Orenburg. In the 18th century, Rychkov spent much time traveling in the Southern Urals and studying the history of the region. In those old days <...> there was a man hailed from the Don Cossacks, of the name Vasily Gugnya; this man, having taken around thirty people out of the local Cossacks as partners <...> went away

from the Don on business or, more to say, for theft (Rychkov, 1896). That is how Rychkov describes the emergence of free Yaik Cossacks. A group of Cossacks-robbers took cover in the reeds on the Caspian Sea and headed for the Yaik River and set up a camp there. The settlements of free Cossacks were mainly of two types: gorodok— town for permanent residence and zimovka (zimovye, zimovishche) — winter camp, a settlement that was used only in winter. As noted by Kharuzin (1885), zimovishcha were just winter shelters abandoned in early spring for militant raids. The Cossack town's gorodki of the 16th–17th centuries were well-protected settlements with randomly arranged huts within wooden and earthen fortifications. They evidently served military purposes. As a rule, in the center of a town, there was a square for the council gatherings (Kazachiy krug) and a church (Fig. 2).




Figure 2. A Cossack village of the 18th century

Another important type of military settlements of the period under review was Russian fortresses, where Cossacks of different nationalities eventually started to serve. The policy of building fortified lines at the borders appeared in Russia in the 15th century, when the first zasechnaya liniya— a line of defense (abatis) — was constructed and included the settlements of Tula, Kozelsk, and others. By the last quarter of the 16th century, it evolved into a long Belgorod line of defense and went far to the south. In 1586, a fortress was built in the mouth of the Samara River; it was named after the river (Fig. 3). The fortress was necessary to defend against the attacks of nomads and to control trade. An important task of the military post was to combat the Volga Cossack freemen. Nevertheless, in 1630, the Volga Cossacks began to cooperate with the Russian fortresses against the nomadic Kalmyks. Over time, the Cossacks decided to legalize their status and become law-abiding subjects of Russia again. Thus, the territory of the Yaik River Basin was developed by the Russian people. The Yaik Cossack Army as a combat unit was established in 1591. Despite the fact that the Cossack free settlements of the Middle Volga were the earliest in the region, the Volga (Russian Volgskoe, or Volzhskoe) Cossack army was officially recognized only in 1734.

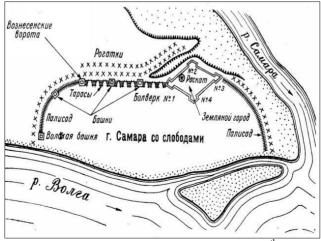


Figure 3. The layout of Samara fortress, the 17th century

A new stage in the development of the region began in the second half of the 18th century. In 1739, they started construction of the Sakmarsk fortresses. Τt included fortress (Sakmarsk. Bekkuva. Prechistenskaya, Vozdvizhenskaya) and redoubts (Nikitinskiy, Zheltyt). Following the foundation of a new foothold in Orenburg, the Samara line (range) was built in 1736. It included the fortresses of Samara, Alekseevsk, Village of service-class Tatars, Krasnosamarskaya, Borskaya, Olshanskava. Buzulukskava: Pogromnvv redoubt. Totskava. Sorochinskaya, Novosergievskaya, Perevolotskaya fortresses, as well as Poltavskiy and the Holy Cross redoubts between them. The most important task of the Orenburg army at that time was the protection of boundaries against the Kazakh (Kirghiz-Kaisak) warriors, which required strengthening of the army. To construct fortified lines in spring 1768, two physical expeditions were formed: to Orenburg and Astrakhan. The first one consisted of three groups headed by Academicians P.S. Pallas and I.I. Lepyokhin and Professor J.P. Falk, under the general superintendence of P.S. Pallas.

line included the Orenburg fortresses Orenburg. Krasnogorskaya, Verkhneozernaya, Ilyinskaya, Guberlinskaya, redoubts Nezhinskiy, Vyazovoy, Volodimerskiy, Gilyarskiy, Nikolskiy, Podgornyy, Razboinyy. The Upper Yaik line consisted of fortresses Tanalytskaya, Urtazymskaya, Kizilskaya, Orskaya, Magnitnaya, Verkhneyaitskaya, and redoubts Kalpatskiy, Teraklinskiy, Berezovskiy, Urtazymskiy, Gyaznushenskiy, Syrtenskiy, Yangelskiy, Verkhne-Kizilskiy. A fortress was also found on a place of the former Cossack freemen; it was called Yaitskiy gorodok. This is a rare example of a fortress that was situated outside fortified lines. The settlement was subsequently moved a little. The Yaik River was renamed as Ural, and the city as Uralsk (Russian State Military Historical Archive, Fund 846, Inventory 16, and Record 22712).

The fortifications of this period did not survive, but chronicles and some drawings or engravings let us assume that in general, they replicated constructions of the same type located in European Russia, because they were built by Russian back-settlers. The towers were rectangular, topped by a gabled hip roof. Inside the towers, there were usually two bridges — log floors for the fighters of lower and upper bout. The planning of Yaitskiy gorodok at the beginning of the 18th century is an example of a settlement of irregular shape and irregular layout (Russian State Military-Historical Archive, Fund 846, Inventory 16, and Record 22840). This irregularity was determined by the unusual configuration of the bed of the Yaikriver, on the banks of which the town was situated. Selitba — residential districts — was located between the curving arms of the river and enclosed by the fortifications (Fig. 4a).





Figure 4. The layout of Yaitsky town at the beginning of the 18th century (a) and in 1776 (b)

Two large residential areas were separated by a wide street and followed the riverbed direction. In general, the settlement was significantly stretched along the river. In one of the areas, there is a clearly visible longitudinal axis — a broad street, which goes to a large square in the center. The opposite side of this square from the broad street faces the river. The irregularly shaped residential blocks and a complex combination of the riverbed and channels formed the picturesque layout of the town. The map of 1776 shows that Yaitskiy gorodok had grown slightly to the east. Its fortifications surrounded a larger areaat that time. New blocks replaced the gardens of the previous plan (Fig. 4b). The map of Uralsk made at the beginning of the 19th century (Fig. 5) shows that by 1822, the size of the town had significantly increased (Russian State Military Historical Archive, Fund 418, Inventory 1, Record 567). The authors of this map tried to make the town streets look regular. The vertical axis, the street with the church square we have already seen on the previous maps, extends through the whole town. An incipient horizontal axis also goes through all the selitba. The districts and blocks have become rectangular. Nevertheless, the picturesque surroundings make the layout interesting. The connecting arms of the river serve as a natural barrier for possible enemies, so the town needs fortifications only on the north side.



Figure 5. The map of Uralsk at beginning of the 19th century

The map of 1869 represents Uralsk and its suburbs as a large regular city without any fortifications. The city's rectangular layout is clearly distinguishable. The districts consist of several sectors of similar form and size (Fig. 6).

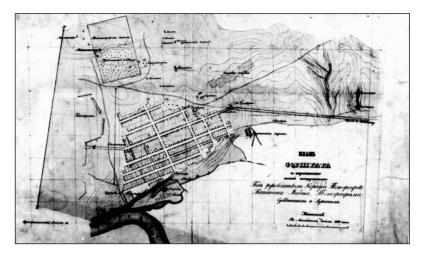


Figure 6. The map of Uralsk in 1869

In most cases, such sector is a Cossacks house — kuren. A Cossack kuren was both a residential place and a fortification. It was two-storied, though in the Middle Volga region, the ground floor was very low. The ground floor was intended for household purposes, while the first floor was designed for sleeping, cooking, having meals, meeting guests, etc. and had a front porch. A significant part of these unique Cossack houses is still preserved in today's Uralsk, at the confluence of the Ural and the Chagan rivers. Besides kurens, this territory still has a typical Cossack Orthodox cathedral — the Cathedral of the Archangel Michael, which was built in 1750 in the classical style with decorative elements of the ancient Russian architecture. The cathedral is large enough; its size was determined by the size of the square for council gatherings (Kazachiy krug).

At the end of the 19th century, Uralsk had 15 churches, 4 mosques and several praying houses of the Old Believers. Broadly, in the territory of Middle Volga and South Urals we can identify two main stages of Cossack settlement development. The first stage is the 16th–17th centuries when most of the villages were simply winter camps or strongly fortified villages of the so-called free Cossacks, and the 18th century when a solid line of defense lines and Cossack fortresses was being formed on a large scale. In the aspect of historical development, the process of formation of architectural and town-planning heritage of Cossacks may be represented as a series of an artificial environment's distinct states. Key parameters of each of the stages are determined by the actual historical situation that is in its turn subject to a range of factors (climatic, cultural, economic and political).

4. DISCUSSION

Altogether, up till now, no comprehensive studies on architecture and town development traditions of the Cossacks in the Middle Volga and South Urals have been put on the table. In a fragmentary fashion, this issue has been tackled in the works written by architects such as Yesaulov (1995), Velikaya (2001), Lazarev (2001), Sulimenko (1997), Terekhin (2002), and others. In recent decades, we have witnessed a revival of Cossacks. On the other hand, the status quo of this movement cannot be regarded as definitely settled. In many a document, for instance, in The Concept of public policy on the Cossacks in the Volgograd Region, the Cossacks are termed an ethnic group. In other documents, they are called cultural-ethnic community, social-ethnic community, classes. In this

connection, new studies have been showing up. Individual contributions to this issue were made by Venkov (2016) Vyoshenskaya Uprising, Gordeev (2006) History of the Cossacks, Kozlov (1996) Caucasus in the destinies of the Cossacks (16th–18th centuries), Matveev (2006) Historical picture of the world of the Kuban Cossacks: social aspects of military mentality, etc. All these works, to a large degree, deal with the history of Cossacks, while their architectural and town development culture and traditions are considered there only in fragments.

Concurrently with the revival of the Cossack movement and due to it, an abundance of amateurish and politicized publications on the subject are coming out. All the works considered here focus on Cossack settlements in various regions of Russia except for the Middle Volga and the South Urals. The villages are analyzed from the perspective of their development history or the state and condition of individual monuments in this or that historical period. The problem of revealing the patterns and tendencies of how the architecture of early Cossack settlements formed itself and what its peculiarities are is, alas, not becoming the object of contemplation or analysis.

5. CONCLUSION

Thus, by the early 19th century, in the Middle Volga and adjacent territories, there had been an established settlement system, an important part of which was the fortified lines of the Cossack fortresses. There were redoubts — the smaller fortifications —

between the fortresses of all lines. The most significant element in the fortress-settlement composition was the fortress itself. Surpassing the residential areas in size and expressiveness, fortresses successfully fitted into the surrounding landscapes and made a strong artistic impression on their contemporaries.

6. RECOMMENDATIONS

Currently, we are witnessing a revival of cultural traditions of ethnic and sub-ethnic populations in various Russia's regions. This process manifests itself in the restoration and reconstruction of individual settlements. At the same time, we observe a steady rise in the public interest in town development and architecture as components of cultural and spiritual heritage. The practical value of this study is that is allowed to: carry out, relying on newly revealed knowledge, comprehensive and systematic restoration and reconstruction of former Cossack settlements; to better fit new buildings in the historical and architectural environment, not spoiling the individuality of a town or a city.

REFERENCES

BIBIK, P. 2001. **Terek Cossacks. Pages of history and revival.** YURKIT. Stavropol. Russia.

GORDEEV, A. 2006. History of the Cossacks. Veche. Moscow. Russia.

GUMILEV, L. 2003. Ancient Russia and the Great Steppe. AST. Moscow. Russia.

- KHARUZIN, M. 1885. **Information about Cossack communities.** M.P. Shchepkin's Printing House. Moscow. Russia.
- KLYUCHEVSKY, V. 2012. **History of social classes in Russia**. KnigapoTrebovaniyu. Moscow. Russia.
- KOZLOV, S. 1996. Caucasus in the destinies of the Cossacks (16th–18th centuries). Kolna. St Petersburg. Russia.
- KRIVOSHCHEKOV, A. 1914. **On the Orenburg border line (essays on the past).** Bulletin of Orenburg educational district. N° 1: 1–24. Russia.
- LAZAREV, A. 2001. Architecture and urban planning in the south of Russia. History. Traditions. Current trends. Rostov State University of Civil Engineering. Rostov-on-Don. Russia.
- MATVEEV, O. 2006. **Historical picture of the world of the Kuban Cossacks: social aspects of military mentality**. In MATISHOV, G.G. (ed.), Cossacks of Russia: past and present. Collection of articles. SSC RAS. Rostov-on-Don. No 1: 396–411. Russia.
- POTTO, V. 1912. **Two centuries of the Terek Cossacks. 1577–1801.**Terek Regional Board Electric Printing House. Vladikavkaz. Russia.
- RYCHKOV, P. 1896. **History of Orenburg** (1730–1750). Orenburg Regional Statistical Committee Publishing House. Orenburg. Russia.
- SAVELYEVA, E. 1915. Cossacks. History. Ancient history of Cossacks. Middle history of Cossacks. The Don Democratic Republic. SPAS. Novocherkassk. Russia.
- SHCHENKOV, A. 1995. **Issues of the historical value of monuments in the Russian restoration in the 1890s**. Restoration and architectural archeology. New materials and investigations. N° 2: 29–37. Russia.
- SHCHERBINA, F. 1910. **History of the Kuban Cossack army: history of the region.** Kuban Regional Board Printing House. Ekaterinodar. Russia.
- STARIKOV, F. 1891. **Historical and statistical sketch of the Orenburg Cossack army.** Breslin's Printing House. Orenburg. Russia.

- SULIMENKO, S. 1997. **Towers of the North Caucasus (spatial symbolization in the house-building creativity of the Highlanders).** Proekt-Press. Vladikavkaz. Russia.
- TEREKHIN, S. 2002. National and regional peculiarities of the Saratov Volga region architecture. Saratov State Technical University. Saratov. Russia.
- TROFIMOV, Y. 1994. **Terek Cossacks: history, traditions, customs.** Kint. Pyatigorsk. Russia.
- VELIKAYA, N. 2001. Cossacks of the Eastern Ciscaucasia in 18th–19th centuries. Rostov-on-Don. Russia.
- VENKOV, A. 2016. Vyoshenskaya Uprising. Veche. Moscow. Russia.
- YESAULOV, G. 1995. Synchronous-iconological approach as a basis for personal development of creative traditions in architecture. Arkhitektura mira. N° 4: 128–145. Russia.





Revista de Ciencias Humanas y Sociales

Año 34, Especial N° 17, 2018

Esta revista fue editada en formato digital por el personal de la Oficina de Publicaciones Científicas de la Facultad Experimental de Ciencias, Universidad del Zulia.

Maracaibo - Venezuela

www.luz.edu.ve www.serbi.luz.edu.ve produccioncientifica.luz.edu.ve